DEMONSTRATION PROJECT PAPER

A. Country: TONGA

B. Title: Improvement and Sustainable Management of Neiafu; Vava'u's

Groundwater Resource

C. Executing Body:

The Ministry of Lands, Survey, Natural Resources and Environment (MLSNRE) shall be the national Executing Agency.

D. Overall Objective: Sustainable water resource assessment and protection of the fragile Neiafu Groundwater Resources

E. Project Purpose: Improved understanding of the quality and quantity of surface water, groundwater, rainwater, coastal receiving waters, and their vulnerabilities to land based pollution.

Components:

A: Mitigation of threats from contaminants;

B: On-the-ground protection; and

C: Development of a Water Resource Management Plan.

The project will address land-based pollution, protection of water supply, vulnerability to climate change and prevention of land degradation. In relation to the Strategic Action Plan for Pacific International Waters, it will include measures to reduce modification to the ecosystems, protect biodiversity and promote integrated coastal and watershed management. It will directly address Theme 1: water resource management, Theme 2, island vulnerability, and Theme 3, awareness raising in the Pacific Regional Action Plan on Sustainable Water Management.

F. Cost of Project: GEF Funding: \$519,000 Co-Funding: \$9,627,000

G. Linkage to National Priorities and Programmes:

Within the GEF Operational Strategy for International Waters this project tackles water and environmental problems using an IWRM approach across GEF Strategic Programme III: Balancing overuse and conflicting uses of water resources in transboundary surface and groundwater basins (with a specific focus on SIDS to protect community surface and groundwater supplies while reducing sewage releases).

The geographical nature of SIDS allows IWRM approaches to rapidly demonstrate the multiple benefits of tackling water resource management in an institutionally horizontal manner, whilst applying a ridge to reef approach, tackling technical and socio-economic issues with communities and civil society at large to demonstrate equity, efficiency and environmental sustainability.

The project will also tackle, through IWRM approaches, many of the issues under GEF Strategic Programmes I and II through identifying and understanding multiple stresses on fragile coastal environments and linking these to freshwater and land management, especially upstream practices; IWRM will contribute to improving coastal fishstocks and biodiversity. IWRM approaches will also include methods to reduce economic and ecologic dead-zones of oxygen deficient water as a result of human and animal sewage waste.

The improvement and sustainability of Neiafu's underground water resource is linked to the following national priorities of the National Strategic Development Plan 8 (SDP8): National Goal 6: Improve health standards; and National Goal 7: Ensure environmental sustainability and disaster risk reduction.

The proposal is also compatible with the following International and Regional Multilateral Agreements to which Tonga is a signatory:

- Pacific Regional Action Plan on Sustainable Water Management
- Strategic Action Plan for Pacific International Waters
- Convention on Biological Diversity
- The Cartagena Protocols
- United Nations Convention to Combat Desertification (UNCCD)
- United Nations Framework Convention on Climate Change (UNFCCC)
- Stockholm Convention on Persistent Organic Pollutants
- Marine Pollution Convention
- Protocol to the Convention on the Prevention of Marine Pollution by Dumping Wastes and other matters

Related to global environmental conventions and agreements, the Ministry of Lands, Survey, Natural Resources & Environment (MLSNRE) is now the coordinating and implementing agency for the outputs of the UN Conference on Environment and Development. For example, the Agenda 21, Barbados Programme of Action and the World Summit on Sustainable Development which resulted in the Johannesburg Plan of Implementation focusing on freshwater and sanitation, energy, health, agriculture & biodiversity.

H. Name and Post of Government Representative endorsing and Demonstration Activity:

- Dr. Nailasikau Halatuituia, Secretary, Ministry of Lands, Survey, Natural Resources & Environment
- 2. Mr. Kelepi Mafi Principal Geologist, Ministry of Lands, Survey, Natural Resources & Environment

I. Project Objectives and Activities

i. Background

The Kingdom of Tonga is an archipelago of 172 coral and volcanic islands, of which 36 are inhabited, spread over 360,000 km² of territorial seas in the South Pacific. The total land area is 747 km² aggregated into the four major groups of Tongatapu and 'Eua (370 km²), Ha'apai (119 km²), Vava'u (143 km²) and the two small Niuas (71 km²) (see Figure 1). The largest of these is Tongatapu on which is located Nuku'alofa, the capital, where about 68 percent of the total population live. The islands are recognized as either volcanic or uplifted coral limestone on a deep pile of sediments of volcanic origin. The volcano form a linear chain on the western side and coral islands to the east. The Limestone islands have been uplifted in blocks in response to crustal movements. During this uplift, which occurred in stages, coral terraces and accumulation of volcanic debris formed the base of the islands seen today.

The 2006 population census reported a total population of 101,169 with a low annual average population growth of only 0.3 percent in the ten years since the previous census, and with an average population density of about 150 persons per km², which is high compared to other islands in the Pacific. The total number of households increased from 16,174 in 1996 to 17,776 in 2006. An estimated population of 80,000 now resides in Australia, New Zealand and the United States (Statistics Department, 2006). There is also significant internal migration, particularly from the outer islands to Tongatapu. The climate of the Tonga archipelago is tropical maritime mild to warm, humid and moderately wet throughout the year, with a mean annual rainfall varying from approximately 1,770mm on Tongatapu and 2,350mm on Vava'u. Table 1 contains some basic climatic data for the three main regions from (1986 – 2004).

Rainfall seasonality is most marked on the Vava'u and the Ha'apai island groups. High humidity occurs throughout the year. The annual mean humidity ranges from 77 percent in Tongatapu to 79 percent in Vava'u. The prevailing winds are Southeast Trades winds, which dominate during the months of May to October, a period when rainfall is lowest and when periodic water shortages occur, especially in the warmer season.

Table 1: Mean annual temperatures and total rainfall for the three main island groups.

Group	Mean Annual Temperatures (in °C)	Total Annual Rainfall (in mm)
Tongatapu	24.4	1728
Ha'apai	25.6	1780
Vava'u	26.5	2180

Source: Civil Aviation Department, 2005

Demonstration Site

Vava'u is the second largest island group situated in the northern part of Tonga (173 ^o 59 ^o West Longitude and 18 ^o 39' South Latitude) (Figure 2). It has a population of (15 485 people (census 2006) and has a total land area of 119 square kilometers (km²). Its flat to rolling topography and moderately steep to steep slopes (between 12% to more than 30%) as well as its scenic beauty make Vava'u an attractive tourist haven. It has 37 villages situated in six districts, Neiafu, Pangaimotu, Eastern, Leimatu'a, Western and Outer Islands (Motu).

Neiafu is the capital of Vava'u (Figure 3). Its aquifer has not been surveyed during the past to understand the quality and quantity of water available to be used by the public. It is also not known how safe this water is for human consumption. Human induced impacts have been increasing and the effect of increased tourism has forced some new developments to be carried out in this area. Not only that but the increase in agricultural demand such as squash pumpkins, kava, root crops such as taro, sweet potato, etc. has introduced farmers to use pesticides to increase their production yield. Sewage treatment and disposal associated with recent commercial and industrial programmes, storm water runoff along major roads traversing the aquifer have led to an unprecedented increase in the loadings of nitrates and phosphates. It is also under threat from over-extraction and attempts at development as prime real estate. Recognising the over-riding importance of the underlying water resource to the demands of Neiafu as well as the adjacent environment, the government is seeking to find a way to ensure the long-term sustainability of this resource. The low and inconsistency in agricultural production and quality is a major problem particularly in maintaining the export markets. This was also identified by the Participatory Rural appraisal under the current DSAP project farmers identified soil water stress as one of the key problems causing low agricultural productivity.

Figure 1: Map of the Kingdom of Tonga with the location of Vava'u.

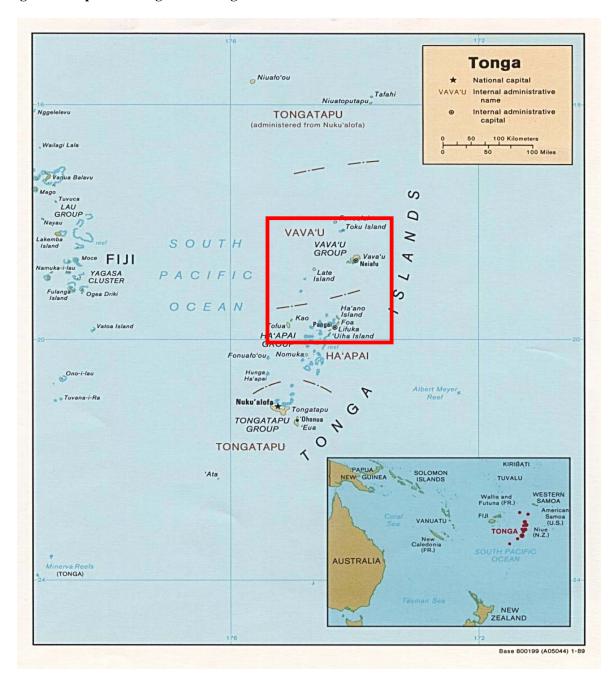
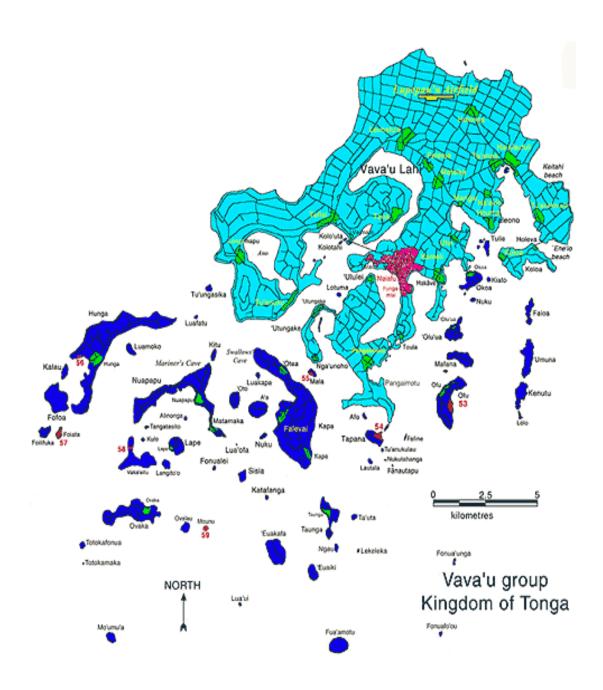


Figure 2: Map of Vava'u Island



In the year 2000, the Government sought technical assistance from FAO in year 2000 to assess the water resources available for agriculture and to appraise irrigation methods available, and to select an appropriate irrigation method that is low cost, water efficient and sustainable. The finding from this study is consistent with past studies noting the insufficient of our ground water resources in some areas to meet the needs of all water users including irrigation.

Pollution

A pollution source survey was conducted in Neiafu where most industrial, commercial, public and government institutions, and the main harbour are located. Waste ranged from medical wastes, transformers containing toxic chemical of PCBs, leaking oil from diesel water pumps and garages, septic waste from households and yachts, cleaning agents, food scraps, and so-forth. Some aluminium cans and glass bottles are recycled and re-used, however, the majority of waste is dumped at an open, unmanaged dump site.

It was reported that septic waste, oil and chemical runoff is a more emerging pollution issue than other wastes produced. Many of the businesses along the harbour have septic tanks at sea-level. Some are not even reachable by the Ministy of Health's septic collection truck. Therefore, the septic tanks are overflowing into the harbour, especially during heavy rains. The businesses also have kitchen drains that drain directly into the harbour. Chemicals from cleaners and boat maintenance are being dumped down the drain and going directly into the harbour. Since the landscape of the harbour makes it very hard to dry dock boats, boat repairs are being done in boat slips in the harbour. This means that paint and oil and other chemicals are directly dumped into the harbour. Yachties dumping into the harbour is also a problem. Not only are they dumping rubbish, but also, they are emptying their septic system into the harbour. All of this direct dumping into the harbour along with construction of causeways, slows the flushing rate of the lagoon and it is a cause for major concern. If these problems continue, the fish, coral, turtles, whales and all other organisms will die or go elsewhere. Polluted coastal waters may seep and contaminate groundwater supply. The harbour will become unsafe for recreational and daily subsistence purposes.

Sanded off paint contaminating the harbour

Boats docking at Neiafu harbour





Leaking oil and gasoline seeps into the ground leaking oil containing PCB





Broken down transformer

Policies

There is no effective policy on water use efficiency and proper management of water resources within Vava'u or for the Kingdom, however, there is a Water Resources Management Bill which is yet to be enacted. The apparent lack of management and capacity is due to no regulation, no staff/resources, little baseline data on aquifer and no one knows who is doing what, when, extracting how much, approval for extraction not present, etc. It is now imperative that policy makers and users accept that existing water resources are finite and need careful management and protection. The hotel and tourism sector generally are critically important to the developing economy of the country, but are also major exploiters of water resources. In view of this growing sector it is now critical to plan water resource management well in advance, enact the Water Resources Management Bill, improve and monitor data on aquifer to enable the protection of the quality and quantity of the resource.

The principal concerns related to the Neiafu Aquifer can therefore be summarised as:

- Threats from agricultural and industrial pollution;
- Threats from domestic (sewage and wastewater) pollution;
- Improper land usage and inappropriate development planning threatening the integrity of the aquifer and water supply;
- Inadequate management and control of water extraction to ensure sustainability;
- Inadequate overall protection of the area and its ecosystem functions (particularly as a water resource);
- Lack of control over leakage and wastage, or in appropriate use of water resources.

As the coastal areas of Neiafu are main areas of tourism and urban development as well as marine livelihoods, this demonstration project will aim to show how it is necessary to control activities in a watershed to protect vital natural resources, in this case, an unconfined coastal aquifer. Protecting this vital natural resource is not only an environmental issue but also one of economic importance.

Tourism and urban development

- Tourism and urban planning as part of the IWRM (with particular emphasis on water resources and wastewater management)
- Mitigating land degradation as a result of inappropriate policies

Protection of water supplies

- Development and implementation of improved and coordinated water resource management and conservation practices
- Improved policies and regulations addressing water supply and demand
- Information capture to drive and support water management policy development
- Ambient environmental monitoring programmes relating to water resource and wastewater management and coastal welfare

ii. Objectives and Activities:

Based on this background, the project proposes to demonstrate the proper management and protection of a critical aquifer through a parallel process of A. Mitigation of threats from contaminants; B. On-the-ground protection; and C. Development of a Water Resource Management Plan.

1. <u>Mitigate Threats from Contaminants</u>

1.1 Review and develop options for implementation for agricultural practices and land-use as they pertain to well-field and aquifer integrity

This will address the growing threat of pollutants and contaminants to the aquifer (both actual and potential) from intensive farming techniques which require high levels of pesticides and fertilizers, tend towards the selection of one cash-crop only, and both actively and passively exclude other natural species of flora and fauna.

1.2 Develop and implement alternative options to minimise impacts of sewage and liquid waste practices (onsite demonstrations)

With the absence of a properly managed landfill for all wastes, septic beds, and the establishment of improper sized septic tanks, etc., these are contributing factors to the potential threat to the aquifer and the health of the people. It is in the hope that the project will establish pilot trials of environmentally friendly septic beds and septic tanks and to develop a Code of Conduct for household septic tanks to be incorporated into the existing Building Code.

1.3 Review health statistics that may be associated to water contamination and address them in all stages of the project

This will involve looking into the health statistics associated with waterborne diseases and monitoring it over the duration of the project and beyond. There should be a noticeable decrease and/or stabilisation in numbers of illness associated with waterborne diseases. This is very much reliant on the information gathered, pilot trials, community and the private sector participation and awareness.

1.4 Consult and address community concerns

This would involve community and stakeholder consultations by use of workshops/meetings and conducting a series of qualitative and quantitative household/business survey. There would be a requirement for a fully participatory consultative process to include all relevant stakeholders throughout the lifetime of the project and beyond. Such a participatory approach is essential for the long-term sustainability of the objectives and deliverables of this initiative.

1.5 Monitoring and compliance based on Water Resource Management Bill

It is crucial to the management of the water resources if the Water Resource Management Bill is implemented under mutual agreement between the managers and consumers of water resource.

2. Protect Aquifer and Supportive Ecosystem

2.1 A Hydro-Geological survey of the aquifer and well-field area

A hydro-geological feasibility analysis component of the project attempts to identify the threats to the groundwater resources base. Three (3) main activities have been identified:

- a) <u>Hydro-chemical and biological tests</u>: involves the testing of water for pH, salinity, faecal coliforms, pesticides and nutrients; and soil samples from within the study area for Persistant Organic Pollutants (POPs) and heavy metals.
- b) <u>Test Borings</u>: which involves boreholes at regular intervals so as to assess the water quality at different levels;
- c) <u>Computer modeling</u>: to assess and make predictions on present and future threats, so that mitigative efforts could be resolved before serious and potentially irreversible impact could take effect.

It is intended to conduct a quantitative and qualitative assessment of the underground water system; prepare water balances and carry out studies of desirable water systems.

2.2 Survey of water wastage and leaks in the groundwater extraction and distribution process

The project will identify those areas of excessive use, areas of wastage, and areas where practices are inappropriate (such as the use of high quality potable water for irrigation purposes).

2.3 Review of options for recovery and recycling of water and reductions in losses in the system (both commercial and domestic)

This would enable to formulate strategies for improved practices (such as recycling, and use of grey-water for irrigation) and reduce wastage which will be coupled to incentives for adopting these improved practices through the pilot trials, relevant stakeholder participation and implementing the Water Management Bill.

2.4 Strengthen evaluation and monitoring of water resources

Strengthening evaluation and monitoring of water resources. This includes strengthening Ministry of Health (MoH), Tonga Water Board (TWB) and Geology surveillance and monitoring of ground water supplies (urban and rural). This strategy may prevent shortages, renovate hydrology stations where necessary, and formulate a scheme for sharing of data amongst key stakeholders.

Strengthening of Geographical Information System (GIS) of MLSNRE to include a system using the current assessment data on soil type, land use intensity risk and desertification risk areas that can easily identify areas most susceptible to drought. This information can be used for determining the type of activity that is recommended for each are and monitoring the changes in land use. Mapping of water users for the aquifer: who uses the water, how much, when, what for, economic benefits, etc., are also useful information for evaluation and monitoring purposes.

2.5 Development of an awareness and training programme for implementation

Reducing pollution through awareness raising using the media, brochures, educational material, community workshops/consultations to strengthen improved sanitation practices to reduce pollution, septic tank rehabilitation, etc. are just a few effective methods of empowering the village communities to take more ownership and responsibility for their water resources. It should hopefully empower communities to take necessary precautionary measures.

2.6 Establish a Committee to oversee the management of the Neiafu aquifer and a Technical Working Group for technical assistance

An establishment of a Neiafu Water Resources Steering Committee with representatives from government, local politicians, nobles, farmers groups, youth groups, women groups, and NGOs would oversee the operation of the demonstration sties with the objective of sustaining the operation of the project towards the end of the project. The coordination will still remain with MLSNRE. A Technical Working Group would also be established to provide technical assistance.

2.7 Capacity Building for institutional strengthening (communities, health services, farmers affected, Neiafu Groundwater Management Committee, etc)

Capacity building for institutional strengthening is very important in order to sustain operations after the duration of the project. This will involve on-the-job training within the project, in-country technical training, community workshops, and a few scholarships for long-term and short-term trainings.

- 3. <u>Develop Water Resource Management Plan for Neiafu, including incentives for water conservation</u>
- 3.1 Develop scenarios for the future of the Aquifer (e.g. major proposed developments and their expected impacts, etc.)
- 3.2 Management strategies
- 3.2 Financial sustainability mechanisms

As a critical importance to the short-term usage and long-term conservation of the existing finite resource, the project will identify those areas of excessive use, areas prone to drought, areas where practices are inappropriate, and areas prone to high levels of contamination. Strategies will be formulated according to the assessments found over the project years to sustainable manage the ground water resource. It will include improved practices, incentives for adopting these improved practices through policy reforms and development of scenarios. Financial strategies to encourage such better management of the finite resource

will also be developed. All will be presented for Cabinet's approval as the Neiafu Water Resource Management Plan.

All the above-mentioned components can be depicted as shown below:

Groundwater Protec	tion
Watershed/Aquifer protection management plan	Improved stakeholder cooperation
Vulnerability Assess	sment
Identify sources and water pollution	quantities of
Analysis of Water	Water Sampling and
Monitoring	Analysis Quality Monitoring
	Watershed/Aquifer protection management plan Vulnerability Assess Identify sources and water pollution Analysis of Water Quality

One of the primary success indicators of the project would be a realistic sustainability and replicable plan which would not only demonstrate and implement financial provisions for the continuation of all objectives with full political support, but would also include a mechanism to replicate any successful lessons and practices within other appropriate areas in Tonga. Most importantly, strengthen cooperation between government organisations and the private sector in managing this resource.

iii. End of Project Landscape:

Data Collection

At the end of the project, control and management of the water resource in Neiafu will be linked and integrated into improved control and management of quality and quantity supply of groundwater. Water abstraction will be carefully monitored and controlled and where the groundwater and well-fields are actively used, it will be protected against contamination and over-extraction.

In particular, the following primary indicators should be apparent:

i. agricultural practices will have altered resulting reduced pollution from agro-chemicals and improved water quality within the aquifer;

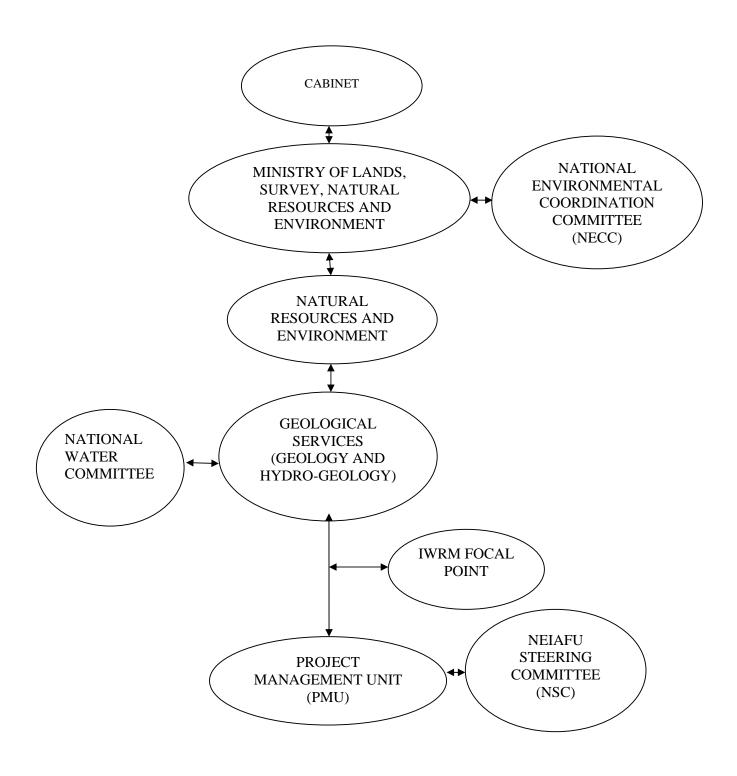
- ii. sewage and wastewater handling practices will have improved resulting a reduced threat to the aquifer;
- iii. policy reform and legislative approvals will reflect support for changes in land-use practice, reduced pollution, sustainable and protective management of the aquifer and well-fields;
- iv. incentives will be in place to promote the policy reform and to actively encourage better management and sustainable use of the water resource as well as conservation of supportive ecosystem functions;
- v. effective monitoring and compliance will be in place to ensure policy requirements are actively maintained;
- vi. a comprehensive management plan will have been adopted by the Cabinet, based on detailed studies of the aquifer and associated resources, and focusing on sustainable development of the land area integrated with long-term protection and conservation of the water resource;
- vii. A government-supported participatory, multisectoral Management Committee will be in place and will be overseeing and monitoring the requirements of the Management Plan

The regional environmental benefits from developing such a model would be in its replication within other Pacific SIDS situations. The adoption of effective models for aquifer protection and sustainable management should result in a marked regional improvement in coastal and watershed environmental quality, supported by communities and stakeholders who recognise improvements within their own quality of life as a result of these initiatives. It is intended that lessons and best practices from this model and from the demonstration approach as a whole could be transferred globally to other SIDS (and non-SIDS) situations as relevant.

J. Project Management Structure and Accountability:

A Project Management Unit (PMU) will be set up under the Environment & Natural Resources Management Division, Ministry of Lands, Survey, Natural Resources & Environment. The PMU will be based in Neiafu, Vava'u and will consist of a Project Coordinator, Project Officer and an Administrative Assistant. The PMU will be guided and instructed by the Neiafu Water Resources Steering Committee. This Committee will include representatives from the relevant government departments, NGOs and the private sector. Other members may be co-opted at the discretion of the permanent membership. The Steering Committee will be chaired by a member from the Environment & Natural Resources Management Division of the Ministry of Lands, Survey, Natural Resources & Environment. The Steering Committee will report to the National Environment Coordinating Committee (NECC) who is chaired by the Minister of Lands, Survey, Natural Resources & Environment. Members of the NECC consist of Ministers of relevant stakeholders, and CEOs, or its equivalent. The Steering Committee ensures that there is appropriate facility for non-government and private stakeholder participation, review, monitor and evaluate project strategies as they are being developed and implemented.

A Technical Working Group will be established to advise the Steering Committee on specific issues. The Technical Working Group may involve stakeholder from Tongatapu, as capacity in Neiafu is very limited. It will also report from time to time, through the PMU, on the status of the demonstration project.



K. Stakeholders and Beneficiaries:

Various government, non-government organizations and institutions will be involved in an integrated and multi-sectoral approach to the development and implementation of the objectives and deliverables of this demonstration project. Permanent memberships of the Water Resource Steering Committee are from the following organisations:

- Ministry of Lands, Survey, Natural Resources & Environment
- Ministry of Health
- Tonga Water Board
- Ministry of Agriculture & Food, Forestry and Fisheries
- Ministry of Works
- Ministry of Tourism
- Ministry of Finance
- Meteorological Services
- Tonga Trust (NGO)
- Langafonua (NGO)
- Rep. from the farmers
- Rep. from National Youth Congress
- District Officer
- Town Officer
- Rep. from private sector
- Rep from Australian Aid
- Rep from New Zealand Aid
- Rep from other Donor (if needed)

It will be essential to involve the public sector and the community to capture knowledge and expertise, to explore new and innovative ideas and options, to foster support for the overall process, and to actively contribute to the implementation of a shared vision for Neiafu, Vava'u.

L. Long-term Sustainability Strategy:

Public awareness and education raised by the use of awareness materials and on the ground demonstration sites plays an important part in strategic plans such as this to minimise the activities that contribute to land and water degradation and drought. People are more passionate about implementing tasks they can relate to and understand compared to those they do not. Use of community-based approaches will benefit from gaining relevant information, and it would also catalyse stakeholder support for basic conservation measures. Stakeholders will be more likely to comply with restrictions on their resource use activities if they understand and support the rules, which can be accomplished through direct community participation in monitoring, planning, and decision-making.

The engagement of the Steering Committee members, Technical Working Group and the community will guarantee long-term sustainability. The national executing agency will keep its role in coordinating the management of water resources and its ongoing implementation as the Management Plan will have established an annual budget to be approved by Cabinet. Each member of the Steering Committee would have incorporated relevant functions of the Management Plan to their respective organisations operations and provide support to the Neiafu Water Management Committee.

Capacity building of civil servants and relevant stakeholders would strengthen implementation of the Management Plan, as they will acquire the necessary skills and knowledge to ensure continuity of the management of the water resource.

M. Replicability:

The project will report back to the NECC once the water resource management process has been successfully demonstrated, and will submit a proposed model for future replication. This report will emphasise the cost of implementing and maintaining similar management strategies in other watersheds versus the long-term economic and environmental damage associated with not providing such mechanisms. It will capture the experiences in community involvement and stakeholder participation as well as the lessons and practices learnt, changes in land-use practices, incentives for water conservation, etc. Where feasible, it will identify other suitable locations within Tonga where similar management approaches could and should be developed. The report will provide indications for funding sources and sustainable revenues to support such approaches. It will also include a work-plan and scheduled cost-estimates for sequential replication.

Equally, if not more important with respect to replicability, will be the potential for transferring the best lessons learnt and practices developed through this demonstration to SOPAC for dissemination throughout the Pacific SIDS. Contacts of relevant agencies involved in the process will also be provided. This approach to groundwater and water resource management will prove extremely valuable to other Pacific and non-Pacific SIDS.

N. Monitoring and Evaluation Process:

The project will be overseen by a Steering Committee made up of stakeholders to the project and chaired by the national executing agency, MLSNRE. The Project Management Unit will produce a brief quarterly Progress Report updating the Steering Committee and the project executing agency on the progress of the Demonstration. A detailed report will be submitted to the regional executing agency via the national executing agency once a year. This report will provide a full review of the workplan to identify project achievements and deliveries versus the approved schedule, budget expenditures, recommendations with respect to any amendments to the workplan and budget, staff contracting and performance, and any other information required by the regional executing agency. Furthermore, the Regional IWRM executing and implementing agency will carry out monitoring and evaluation of all of the national IWRM demonstration projects as part of the Full IWRM Project.

The End-of Project landscape provides initial guidance on the indicative areas of success that would need to be measured (section I.iii, i-vii above). As part of its implementation stage, the PMU will develop a detailed list of indicators which will be approved by the Steering Committee and will be submitted to the Executing Agency as part of the PMU's first Progress Report. This indicator measurement mechanism will be linked to and measured against a baseline situation as defined in the early stages of the Demonstration Project through the establishment of a baseline inventory. Table 2 shows a draft project Monitoring and Evaluation Framework. This will be expanded on during the first 6 months of the project with all project stakeholders.

Components	Activities	Baseline Indicators	Target Indicators
A. Mitigate Threats from Contaminants	A1. Review and develop options for implementation for agricultural practices and land-use as they pertain to well-field and aquifer integrity	Identification of type and quantity of pollutants entering aquifer at project start	Reduction in pollutants by 20% from baseline levels
	A2. Develop and implement alternative options to minimise impacts of sewage and liquid waste practices (onsite demonstrations)	No of septic tanks leaking and volume of pollution	Reduction in septic tank leakage by 50% above baseline levels
	A3. Review health statistics that may be associated to water contamination and address them in all stages of the project	No. of reported illnesses related to waterborne diseases and pollution	Reduction in reported illnesses by 40% from baseline levels
	A4. Consult and address community concerns	No. of community consultations and involvement in decisions at project start	Increase in community involvement by 100% from baseline levels
	A5. Monitoring and compliance based on Water Resource Management Bill	Water Resources Mgmt Bill in place and working	Fully functioning water resources mgmt bill in place and regulated and draft IWRM plan and policies in place
B. Protect Aquifer and Supportive Ecosystem	B1. A Hydro-Geological survey of the aquifer and well-field area	Water Quality testing at project start	Regular water quality monitoring system in place with distribution of results to stakeholders via the Aquifer Mgmt Committee
	B2. Survey of water wastage and leaks in the groundwater extraction and distribution process	Leakage and water use survey at project start. % of daily supply leakage.	Reduction by 40% from baseline in water supply. Leakage monitoring processes in place and TWB actively working to reduce leaks including cost recovery improvement for O&M
	B3. Review of options for recovery and recycling of water and reductions in losses in the system (both commercial and domestic)	Assessment of existing water re-use schemes and approaches	10% of urban water recycled by project end
	B4. Strengthen evaluation and monitoring of water	Evaluate existing monitoring approaches	Monitoring plans in place and

	resources	across different institutions	institutions actively monitoring and reporting to the Aquifer Mgmt Committee.
	B5. Development of an awareness and training programme for implementation	Evaluate existing awareness materials and their impact with target audience	50% increase in awareness materials and monitoring of their impact and effectiveness on an annual basis by project end
	B6. Establish a Committee to oversee the management of the Neiafu aquifer and a Technical Working Group for technical assistance	Evaluate existing management approaches and mechanism for the Nieafu aquifer at project start	Aquifer Mgmt Committee and TWG in place by Year 3 of project
	B7. Capacity Building for institutional strengthening (communities, health services, farmers affected, Neiafu Groundwater Management Committee)	Evaluate existing training given & identify & evaluate other capacity building activities done	Increase in targeted, relevant and applicable capacity building up by 30% from baseline.
C. Develop Water Resource	C1. Develop scenarios for the future of the Aquifer (e.g. major proposed developments and their expected impacts, etc.)	Evaluate the develop scenario and make modification as time goes by to fit the overall objective.	60% of the developed scenarios fully tested by the end of the project
Management Plan for Neiafu, including	C2. Management strategies	Continuous Evaluate the management strategies with the intention to make it more effective and efficiency.	70% of the target management strategies obtain during the lifetime of the project
incentives for water conservation	C3. Financial sustainability mechanisms	Continuous evaluate option of financial resources in order to ensure the sustainability of the project is obtained after the life-time of the project.	At the end of the project funding sources have been secured to run the project for another 5 years.

Table 2: Monitoring and Evaluation Framework

O. Co-Financing

Donor	Co-financing Project/Programme	US\$
EU	Pacific HYCOS	79,000
EU Water Facility	IWRM National Planning Programme	48,000
EU	Disaster Preparedness Initiative	1,000,000
EU	Vava'u Outer Islands Photovoltaic Electrification Rehabilitation	7,000,000
Govt of Tonga	Community Support Programme and Urban Development	1,500,000
Total		9,627,000

P. Budget

Project Management Unit Full-time Project Staff (48 months GE Project Manager Level Administrative Assistant Level Project Office Office Communication telept Utilities elect Office equipment Laptc Software and licenses for co Office supplies statio Project management and monitoring. Workshops two @ Digital video/still camera 1 Dig Maintenance Office equipment comp Maintenance Steering Co PMU travel meet NECC 1 me Metigate Threats from Contaminant Review and develop options for imple Review of Land-use practices and associated pollution threats Review water supply surve infrastructure option	nonths @ 500/month shone, fax, e-mail @ 200/month tricity, water @ 150/month op, printer, desktop, etc. omputers, etc. onery 200/workshop gital camera & supplies puters, etc. ommittee meetings travel, per diem, etc. to 4 tings/year @ 1,250/meeting peting/year -total:	40,000 10,000 6,000 6,000 1,500 5,000		19,440 7,560 30,000 30,000 1,000 3,600 4,500 4,500 8,000 1,000 82,000	Govt Govt Govt	S9,440
Full-time Project Staff (48 months GE Project Manager Level Administrative Assistant Level Project office Office rental 60 m Communication telept Utilities electroffice acquipment Lapte Software and licenses for cc Office supplies statio Project management and monitoring two Keynolds of the Communication Utilities of the Communication of the C	nonths @ 500/month hohone, fax, e-mail @ 200/month tricity, water @ 150/month op, printer, desktop, etc. omputers, etc. ommittee meetings J travel, per diem, etc. to 4 tings/year @ 1,250/meeting seting/year -total:	10,000 6,000 6,000 400 1,500		19,440 7,560 30,000 900 6,000 1,000 3,600 4,500	Govt	17,560 30,000 6,000 900 12,000 1,000 3,600 400 1,500 1,500
Project Manager Level Administrative Assistant Level Administrative Assistant Level Administrative Assistant Level Project office Office rental 60 m Communication telepl Utilities elect Office equipment Lapte Software and licenses for cc Office supplies station Project management and monitoring Workshops Itwo © Digital video/still camera 1 Dig Maintenance Office equipment comp Meiafu Water Resources Steering Co PMU travel meet NECC 1 me Mitigate Threats from Contaminant Review and develop options for imple Review of Land-use practices and associated pollution threats Mitigate Threats from Contaminant Review and develop options for imple Review of Land-use practices and associated pollution threats Review water supply infrastructure option	nonths @ 500/month hohone, fax, e-mail @ 200/month tricity, water @ 150/month op, printer, desktop, etc. omputers, etc. ommittee meetings J travel, per diem, etc. to 4 tings/year @ 1,250/meeting seting/year -total:	10,000 6,000 6,000 400 1,500		7,560 30,000 900 6,000 1,000 3,600 4,500 8,000 1,000	Govt	17,560 30,000 6,000 900 12,000 1,000 3,600 400 1,500 1,500
Administrative Assistant Level Project office Office rental 60 m Office rental 60 m Communication telept Utilities electr Office equipment Laptc Software and licenses for cc Office supplies statio Project management and monitoring Workshops two © Digital video/still camera 1 Dig Maintenance Office equipment comp Maintenance Office equipment long Maintenance Office quipment station Mitigate Threats from Contaminant Review and develop options for imple Review of Land-use practices and associated pollution threats Wast Infras Review water supply infrastructure	and 11/10 govt. rate anonths @ 500/month anonths @ 500/month anonths @ 500/month anonth @ 200/month anonth @ 200/month anop, printer, desktop, etc. anoputers, etc. anonery systems established @ 200/workshop gital camera & supplies puters, etc. anomittee meetings travel, per diem, etc. to 4 tings/year @ 1,250/meeting aeting/year -total: atts ementation cultural practices review	10,000 6,000 6,000 400 1,500		7,560 30,000 900 6,000 1,000 3,600 4,500 8,000 1,000	Govt	17,560 30,000 6,000 900 12,000 1,000 3,600 400 1,500 1,500
Office rental 60 m Communication teleptic variable. 60 m Coffice equipment Lapte Software and licenses for complete variable. 60 m Coffice equipment station variable. 60 m Coffice equipment land monitoring. 60 m Coffice equipment complete variable. 60 m Coffice equipment complete variable. 60 m Comp	ohone, fax, e-mail @ 200/month tricity, water @ 150/month tricity, water @ 150/month op, printer, desktop, etc. omputers, etc. ommittee meetings J travel, per diem, etc. to 4 tings/year @ 1,250/meeting seting/year -total:	6,000 400 1,500 5,000	0	900 6,000 1,000 3,600 4,500 8,000	Govt	6,000 900 12,000 1,000 3,600 4,000 4,500
Office rental 60 m Communication teleptic variable. 60 m Coffice equipment Lapte Software and licenses for complete variable. 60 m Coffice equipment station variable. 60 m Coffice equipment land monitoring. 60 m Coffice equipment complete variable. 60 m Coffice equipment complete variable. 60 m Comp	ohone, fax, e-mail @ 200/month tricity, water @ 150/month tricity, water @ 150/month op, printer, desktop, etc. omputers, etc. ommittee meetings J travel, per diem, etc. to 4 tings/year @ 1,250/meeting seting/year -total:	6,000 400 1,500 5,000	0	900 6,000 1,000 3,600 4,500 8,000	Govt	6,000 900 12,000 1,000 3,600 4,000 4,500
Utilities electr Office equipment Laptc Software and licenses for cc Office supplies statio Project management and monitoring workshops two Digital video/still camera 1 Dig Maintenance Office equipment comp Neialu Water Resources Steering Co PMU Meet NECC 1 me Sub- Mitigate Threats from Contaminant Review and develop options for imple Review of Land-use practices and associated pollution threats water supply infrastructure option	uricity, water @ 150/month op, printer, desktop, etc. omputers, etc. onery systems established @ 200/workshop gital camera & supplies puters, etc. ommittee meetings I travel, per diem, etc. to 4 tings/year @ 1,250/meeting seting/year -total: its ementation cultural practices review	6,000 400 1,500 5,000	0	6,000 1,000 3,600 4,500 8,000 1,000	Govt	900 12,000 1,000 3,600 400 1,500 4,500
Office equipment Lapto Software and licenses for co Office supplies statio Project management and monitoring. Workshops Iwo © Digital video/still camera 1 Dig Maintenance Office equipment comp Neiafu Water Resources Steering Co PMU travel meet NECC 1 me Mitigate Threats from Contaminant Review and develop options for imple Review of Land-use practices and associated pollution threats Review water supply infrastructure option	op, printer, desktop, etc. omputers, etc. omputers, etc. omputers, etc. general experiments and experiments are experiments and experiments and experiments and experiments are experiments and experiments and experiments are experiments and experiments and experiments are experimental experiments and experiments are experiments and experiments are experimental experiments and experiments are experimental experiments and experiments are experimental experiments. The experiments are experimental experiments are experimental experiments and experiments are experimental experiments. The experiments are experimental experiments and experiments are experimental experiments and experiments are experimental experiments. The experiments are experimental experiments and experiments	400 1,500 5,000	0	6,000 1,000 3,600 4,500 8,000 1,000	Govt	12,000 1,000 3,600 400 1,500 4,500
Software and licenses for cc Office supplies statio Project management and monitoring Workshops two @ Digital video/still camera 1 Dig Maintenance Office equipment comp Meiafu Water Resources Steering Co PMU travel meet NECC 1 me NECC sub- Mittigate Threats from Contaminant Review and develop options for imple Review of Land-use practices and associated pollution threats water Water Review of Land-use practices and associated pollution threats water Variation water Variat	omputers, etc. omery systems established @ 200/workshop gital camera & supplies puters, etc. ommittee meetings J travel, per diem, etc. to 4 tings/year @ 1,250/meeting seting/year -total:	400 1,500 5,000	0	1,000 3,600 4,500 8,000 1,000	Govt	1,000 3,600 400 1,500 4,500
Project management and monitoring. Workshops Iwo © Digital video/still camera 1 Dig Maintenance Office equipment comp Neiafu Water Resources Steering Co PMU travel meet NECC 1 met NECC 1 met Sub- Mittigate Threats from Contaminant Review and develop options for imple Review of Land-use practices and associated pollution threats Wast Infras Review water supply surve option	systems established @ 200/workshop gital camera & supplies puters, etc. pmmittee meetings I travel, per diem, etc. to 4 tings/year @ 1,250/meeting peting/year -total: its ementation cultural practices review	5,000	0	4,500 8,000 1,000		400 1,500 4,500
Workshops Itwo @ Digital video/still camera 1 Dig Maintenance 1 Digital video/still camera 1 Dig Maintenance Comp Neiafu Water Resources Steering Co PMU travel meet NECC 1 meet Sub- Mitigate Threats from Contaminant Review and develop options for imple Review of Land-use practices and associated pollution threats Wast Infras Review water supply infrastructure option	@ 200/workshop gital camera & supplies puters, etc. puters, etc. puters, etc. travel, per diem, etc. to 4 tings/year @ 1,250/meeting eteing/year -total: tits ementation cultural practices review	5,000	0	8,000 1,000		1,500 4,500
Workshops Itwo @ Digital video/still camera 1 Dig Maintenance 1 Digital video/still camera 1 Dig Maintenance Comp Neiafu Water Resources Steering Co PMU travel meet NECC 1 meet Sub- Mitigate Threats from Contaminant Review and develop options for imple Review of Land-use practices and associated pollution threats Wast Infras Review water supply infrastructure option	@ 200/workshop gital camera & supplies puters, etc. puters, etc. puters, etc. travel, per diem, etc. to 4 tings/year @ 1,250/meeting eteing/year -total: tits ementation cultural practices review	5,000	0	8,000 1,000		1,500 4,500
Maintenance Office equipment comp Neiafu Water Resources Steering Co PMU travel PMU Meet NECC 1 meet Sub- Mitigate Threats from Contaminant Review and develop options for imple Review of Land-use practices and associated pollution threats Review water supply infrastructure option	puters, etc. committee meetings I travel, per diem, etc. to 4 tings/year @ 1,250/meeting seting/year -total: its ementation cultural practices review	5,000	0	8,000 1,000		4,500
Office equipment comp Neiafu Water Resources Steering Co PMU travel meet NECC 1 mee Sub- Mitigate Threats from Contaminant Review and develop options for imple Review of Land-use practices and associated pollution threats Wast Review water supply infrastructure option	ommittee meetings to travel, per diem, etc. to 4 tings/year @ 1,250/meeting eeting/year -total: tis ementation cultural practices review		0	8,000 1,000		13,000
Neiafu Water Resources Steering Co PMU travel meet NECC 1 meet NECC 1 meet Sub- Mitigate Threats from Contaminant Review and develop options for imple Review of Land-use practices and associated pollution threats Wast Infras Review water supply surve option	ommittee meetings to travel, per diem, etc. to 4 tings/year @ 1,250/meeting eeting/year -total: tis ementation cultural practices review		0	8,000 1,000		13,000
PMU meet NECC 1 meet NECC 1 meet Sub- Sub- Mitigate Threats from Contaminant Review and develop options for imple Review of Land-use practices and associated pollution threats Review water supply infrastructure infrastructure	Utravel, per diem, etc. to 4 tings/year @ 1,250/meeting setting/year -total: tts ementation cultural practices review		0	1,000	Govt	
PMU travel meet NECC 1 me Sub- Mitigate Threats from Contaminant Review and develop options for imple Review of Land-use practices and associated pollution threats Wast Review water supply surve infrastructure option	tings/year @ 1,250/meeting setting/year -total: -total		0	1,000	Govt	
NECC 1 me Sub- Mitigate Threats from Contaminant Review and develop options for imple Review of Land-use practices and associated pollution threats Review water supply infrastructure 1 meritary Agric Wast	eting/year -total: -its -ementation -cultural practices review		0	1,000	Govi	
Mitigate Threats from Contaminant Review and develop options for imple Review of Land-use practices and associated pollution threats Review water supply infrastructure Sub- Agric Wast infras	-total: ts ementation cultural practices review	68,900	0	82,000		
Mitigate Threats from Contaminant Review and develop options for imple Review of Land-use practices and associated pollution threats infras Review water supply infrastructure Mitigate Threats from Contaminant Agric Wast	its ementation cultural practices review	68,900	0	82,000		
Review and develop options for imple Review of Land-use practices and associated pollution threats Review water supply infrastructure Review and develop options for imple Agric Wast	ementation cultural practices review					150,900
Review of Land-use practices and associated pollution threats Wast infras Review water supply infrastructure option	cultural practices review				1	1
and associated pollution threats Wast infras Review water supply surve option					Diseases	ı
threats Wast infras Review water supply surve infrastructure option		6,000		3,000	Disaster Preparedness	9,000
Review water supply surve infrastructure option		6,400		3,000	Initiative,	9,400
Review water supply surve infrastructure option					Photovoltaic Rehabilitation,	
infrastructure option	structure and identify leakages, ey of water wastage and leaks, review		1		Community	
L	ons for recovery and recycling of water	26,000		100,000	Support	126,000
Develop and implement onsite	te demonstrations to minimise impacts		1		Programme, Pacific	
alternative options of se	ewage and liquid waste practices	30,000		35,000	HYCOS	65,000
Review health statistics and commun	nity consultation					
	nture review, setup database of mation	4,000	1	1,000		5,000
Participatory ecological and					Community Support	
socio-economic surveys 10 x 5 Consult, address community	5-day survey@120/day	8,000		8,000	Programme	16,000
	duct 4 workshops	4,000		3,000		7,000
Sub-	-total:	84,400	0	153,000		237,400
		,		,		
Protect Aquifer and Supportive Eco Hydro-geological survey	osystem					
testin	ng of water pH, salinity, faecal					
	orms, pesticides and nutrients; soil ples, and heavy metals	6,000	1			6,000
Environmental sampling/survey	pies, and neavy metals	6,000			1	6,000
	ater quality analyses	7,000			D: .	7,000
Natural resource and ecosystem survey basel	eline foundation survey	15,000	1		Disaster Preparedness	15,000
	ng and boring gears	40,000			Initiative,	40,000
Specialised technical for hy	ydro-geological surveys and modelling		1		Photovoltaic Rehabilitation,	
	pment, data processing, etc.	80,000			Community	80,000
Maintenance of field	-	40.000			Support Programme,	
	ntenance of sampling equipment,etc. ing of officers, communities, health	40,000			Programme, Pacific	40,000
inspe	ectors on use of equipment, analysis,			1	HYCOS	
	ey techniques, etc. luction of brochures, educational	40,000	 		1	40,000
	erials, community awareness		1			
	shops, TV and radio programmes, ers, etc.	40,000		1	ĺ	40,000
ĺ						
Sub-	-total:	268,000	0	0		268,000
Develop Water Resource Managem	nent Plan		!		ı	<u> </u>
estab	blish & implement resource					
	agement legislation and Neiafu Water agement Plan	40,000		15,000	ĺ	55,000
Deve	elop effective enforcement system	11,000		3,000		14,000
Financial sustainability				40.05		
mechanism Identi	tification of long-term funding ncial and sustainability training for all	4,100	 	12,000	EU Water	16,100
Finar	r communitees	25,000		12,000	Facility, Govt	37,000
Finar water				1	ĺ	
Finan water Monitoring & evaluation				6,000		15,000
Finar water Monitoring & evaluation undertaken by stakeholders within the Project		9,000		2,230		.5,550
Monitoring & evaluation water undertaken by stakeholders within the Project Monitoring & evaluation of			, !			
Finar water Monitoring & evaluation undertaken by stakeholders within the Project		9,000 8,600	<u> </u>	2,000		10,600
Finar water Monitoring & evaluation undertaken by stakeholders within the Project Monitoring & evaluation of Project activities	-total:		0			
Monitoring & evaluation undertaken by stakeholders within the Project Monitoring & evaluation of Project activities	-total:	8,600	0	2,000		10,600

Notes: The co-financing allocated against each budget row does not necessarily equal the total amount of co-financing available to the project as activities will be further defined in the first 6 months of the project and co-financing will be re-allocated during this period

Q. Letters of Co-Financing

See country files for co-financing letters.

ANNEX 1: INCREMENTAL COST ASSESSMENT DATA

REGIONAL SUSTAINABLE INTEGRATED WATER RESOURCES AND WASTEWATER MANAGEMENT IN PACIFIC ISLAND COUNTRIES

INCREMENTAL COST ASSESSMENT DATA - NEIAFU, VAVAÚ, KINGDOM OF TONGA BASELINE ACTIVITES

On-going/planned activities related to IWRM	Benefits	Remark on Baseline scenario
Water Safety Plan for Tongatapu	1.Provision of safe water supply 2. Efficient water services 3. Sustainability and reliability of services 4. Public health	Benefit mostly by Tongatapu therefore activity regarded as Baseline
Assesment of Groundwater Resources (Tongatapu)	1. Community developments 2. access to clean water supply,schools, roads and capacity building	Community benefits therefore activity regarded as Baseline
Japanese Grassroots Grant Projects	Small scale projects for rural communities (RWSS water projects)	Normal rural communities support therefore activity regarded as Baseline
Regional food security program	Food security and alternative marine trade in rural areas	1. Food security 2. Marine resources for communities therefore Baseline activity
Community Support Program & Urban Development	1. Neiafu Community Development 2. Improvement of Neiafu drainage 3 Improvement of Community sanitation infrastructure	1. Access to safe water supply, 2. Improved sanitation, 3. Improved standard of living, 4. Small scale social and economic developments in the rural areas therefore normal Baseline activity

Water Safety Plan Awareness for Tongatapu	Benefit Community 2. Development of skill and Knowledge	1. Increase awareness of the water safety 2. Support economic growth, 3. Sustainable management of water resources therefore regarded as Baseline activity
Water Safety Plan Project	1. Provision of safe water supply, 2. Improved sanitation, 3. Public health, 4. Economic growth, 5. Social activities	Normal water supply upgrade for Nukuálofa township thus a Baseline activity
Hydrological Services	1. Water resources data, 2. Management and planning of use of water resources, 3. Water related hazards, 4. Education and awareness	Normal activity of the country thus can be a Baseline activity
Meteorological Services	1. Climate data, 2. Weather forecasting, 3. Climate change and cyclone, 4. Education and awareness	Normal activity of the country thus can be a Baseline activity

ANNEX II: INCREMENTAL COST ASSESSMENT DATA; ALTERNATIVE SCENARIO

REGIONAL SUSTAINABLE INTEGRATED WATER RESOURCES AND WASTEWATER MANAGEMENT IN PACIFIC ISLAND COUNTRIES

INCREMENTAL COST ASSESSMENT DATA KINGDOM OF TONGA ALTERNATIVE SCENARIO

On-going/planned activities related to IWRM	Benefits	Remarks on Alternative scenario
National Plant Growing Project	Promote the growing of traditional plant and other plant through out the Kingdom of Tonga and also strengthnening communities participation and develop capacity to manage and protect the resources	This program is a function of the Forest Department therefore may be regarded as potential Alternative scenario
Forestry sector management and conservation	Identified issues to promote forest sustainability and conservation will be implemented by various organisation	Additional to current Forest Department function therefore the activity contributes to global benefits thus regarded as potential Alternative scenario
Pacific HYCOS	A regional project supporting countries to further current activities in water resources	This additional to current in-country activities in water resources assessment therefore it is regarded as potential Alternative scenario
IWRM ACP-EUWF	A regional project supporting countries to further current activities in water resources	This additional to current in-country activities in water resources assessment therefore it is regarded as potential Alternative scenario

National Adaptation Program for Action (NAPA)	To prepare the country to cope with climate change impacts	Additional to current function of the Meteorological Services in providing advise to understand and cope with extreme climate events thus may be regarded as potential Alternative scenario
Second National Communication	To prepare programs and measures to facilitate the adequate mitigation and adaptation to climate change	This is additional to current environmental functions in the country which provides global benefit therefore regarded as potential Alternative scenario
SOPAC Disaster Preparedness Initiative	Improve water security through water legislation and policy reform in the water sector	This promotes IWRM and furthers current activities in the country therefore can be regarded as Alternative scenario
Urban Development	To prepare the urban area to meet the necessary requirement to maintain sustainable used of natural resources (Water and energy	This will promote IWRM and furthers activities in the country therefore can be regards as alternative
Increase Water Production and Storage capacity (Vavaú and Tongatapu	To provide continuous supply of water to the Neiafu and Nukuálofa area.	Increase the water storage and ensure sustainability of water supply is maintain. This regard as Alternative scenario

Comparison of activities and project outputs

Baseline activities	Project component	Cost (US\$)
Assesment of Groundwater Resources (Tongatapu)	1	\$1,000,000
Increase Water production and Storages for Tongatapu and Vavaú	2	\$7,000,000
Water Safety for Tongatapu	3	\$1,000,000
Japanese Grassroots Grant Projects	4	\$100,000
Total	•	\$9,100,000

Alternative scenario activities	Project component	Cost (US\$)
Pacific HYCOS	1	\$79,000
Community and Support Program and Urban Development	2	\$1,850,000
SOPAC Disaster Preparedness Initiative	3	\$1,490,000
Increase Water production and storages for Tongatapu and Vavaú	4	\$3,400,000

Total \$6,819,000

ANNEX III: INCREMENTAL COST ASSESSMENT

REGIONAL SUSTAINABLE INTEGRATED WATER RESOURCES AND WASTEWATER MANAGEMENT IN PACIFIC ISLAND COUNTRIES

INCREMENTAL COST ASSESSMENT DATA - KINGDOM OF TONGA

On-going/planned activities related to IWRM	Activity type	Benefits	Baseline	Potential Alternative scenario
National Plant Growing Project	National activity	National and Global		
Forestry sector management and conservation	National activity	National and Global		
Water Safety Plan for Tongatapu	National activity	National only		
Assesment of Groundwater Resources (Tongatapu)	National activity	National only		
Pacific HYCOS	National activity	National and Global		
IWRM ACP-EUWF	Regional project	National and Global		
National Adaptation Program for Action (NAPA)	Regional project	National and Global		
Second National Communication	Regional project	National and Global		

SOPAC Disaster Preparedness Initiative	Regional project	National and Global
Regional food security program	National activity	National only
SOPAC Disaster Preparedness Initiative	National activity	National and Global
Water Safety Plan Project	National activity	National only
Japanese Grassroots Grant Projects	National activity	National only
Vavaú outer island photovoltaic electrification rehalitation	Regional project	National and Global
Hydrological Services	NGO activity	National only
Meteorological Services	National activity	National only
Community Support Program and Urban Development	National activity	National only